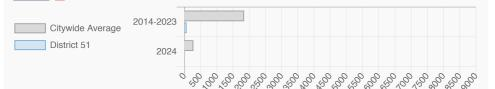


FRANK MORANO

NY City Council District 51 9 @frankmorano

Todt Hill-Emerson Hill-Lighthouse Hill-Manor Heights, New Springville-Willowbrook-Bulls Head-Travis, Freshkills Park (North), Oakwood-Richmondtown, Great Kills-Eltingville, Arden Heights-Rossville, Annadale-Huguenot-Prince's Bay-Woodrow, Tottenville-Charleston, Freshkills Park (South), Great Kills Park

Affordable Housing Construction in District: 2014-2024

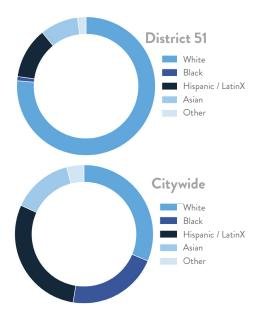


Every Neighborhood Must Do Its Part To Solve New York's Affordable Housing Crisis

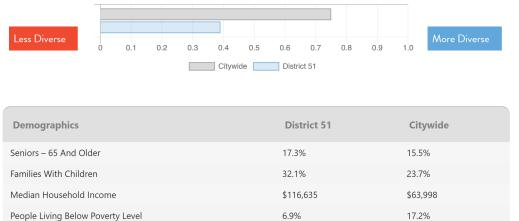
In New York City 500,000 households pay more than half their income in rent and 140,000 people were homeless while statewide New York has a shortage of 711,000 apartments affordable to very low-income households according to the most recent estimates.



Who lives in District 51?



Racial Diversity Index



What is the housing stock in District 51?

What are the housing needs in District 51?

Housing Need	District 51	Citywide Avg Per District
Rental Vacancy Rate	5.4%	3.6%
Rent Burdened Households	44.9%	49.6%
Severely Rent Burdened Households	24.0%	26.8%
Expiring Affordable Units 2025-2029	25	1,624
Percent Overcrowded	2.3%	5.3%
Code Violations Per 100 Units	1.4	26.4
NYCHA Capital Needs	\$0	\$1,467,444,775

Housing Stock	District 51	Citywide Avg Per District
NYCHA Units	-	3,033
Section 8 Units	181	3,149
Density: PPL Per Acre	11.3	44.7
Percent Homeowners	79.8%	32.9%
Percent Renters	20.2%	67.1%
Rent Regulated Units	N/A	18,837
Units In 1-4 Family Homes	94.9%	38.0%
Units In 5-19 Unit Buildings	2.3%	13.1%
Units In 20+ Unit Buildings	2.8%	48.7%
Housing Production	District 51	Citywide Average
Housing Units In 2023	65,477	72,971
New Housing Units In 2024	220	740
Housing Units In 2024	65,697	73,711
Percent Change In 2024	0.34%	1.00%

View the tracker at tracker.nyhc.org

thenyhc.org | @thenyhc

NEW YORK___________ HOUSINGCONFERENCE

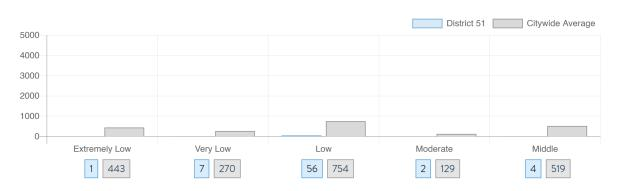
FRANK MORANO

NY City Council District 51 9 @frankmorano

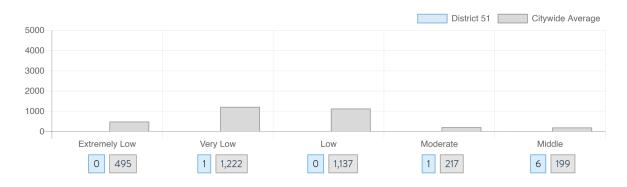
Todt Hill-Emerson Hill-Lighthouse Hill-Manor Heights, New Springville-Willowbrook-Bulls Head-Travis, Freshkills Park (North), Oakwood-Richmondtown, Great Kills-Eltingville, Arden Heights-Rossville, Annadale-Huguenot-Prince's Bay-Woodrow, Tottenville-Charleston, Freshkills Park (South), Great Kills Park

What affordable housing is being produced?

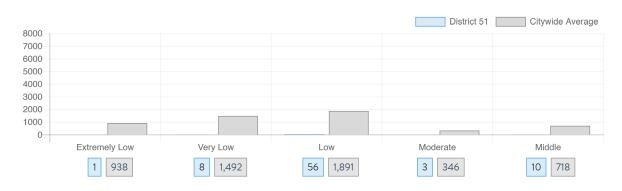
Affordable housing construction in district compared to Citywide average: 2014 - 2024



Affordable housing preserved in district: 2014 - 2024



Total affordable housing production in district: 2014 - 2024



NYC B B B HOUSING TRACKER

View the tracker at tracker.nyhc.org

thenyhc.org @thenyhc