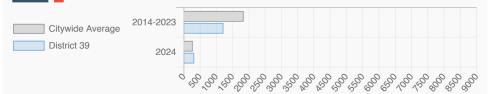


SHAHANA HANIF

NY City Council District 39 🛩 @CMShahanaHanif

Downtown Brooklyn-DUMBO-Boerum Hill, Carroll Gardens-Cobble Hill-Gowanus-Red Hook, Park Slope, Windsor Terrace-South Slope, Sunset Park (West), Green-Wood Cemetery, Prospect Heights, Borough Park, Kensington, Flatbush (West)-Ditmas Park-Parkville, Prospect Park

Affordable Housing Construction in District: 2014-2024

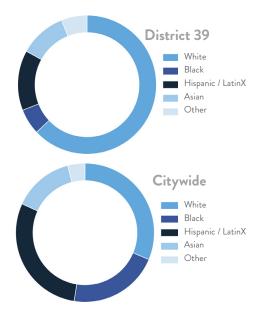


Every Neighborhood Must Do Its Part To Solve New York's Affordable Housing Crisis

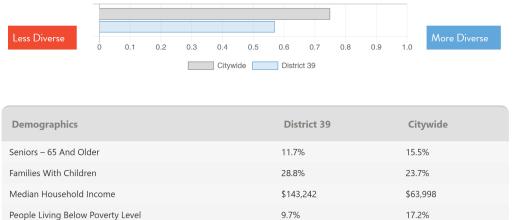
In New York City 500,000 households pay more than half their income in rent and 140,000 people were homeless while statewide New York has a shortage of 711,000 apartments affordable to very low-income households according to the most recent estimates.



Who lives in District 39?



Racial Diversity Index



What is the housing stock in District 39?

What are the housing needs in District 39?

Housing Need	District 39	Citywide Avg Per District
Rental Vacancy Rate	3.9%	3.6%
Rent Burdened Households	38.6%	49.6%
Severely Rent Burdened Households	18.2%	26.8%
Expiring Affordable Units 2025-2029	1,696	1,624
Percent Overcrowded	4.2%	5.3%
Code Violations Per 100 Units	19.2	26.4
NYCHA Capital Needs	\$848,032,498	\$1,467,444,775

Housing Stock	District 39	Citywide Avg Per District
NYCHA Units	1,668	3,033
Section 8 Units	1,489	3,149
Density: PPL Per Acre	64.4	44.7
Percent Homeowners	39.4%	32.9%
Percent Renters	60.6%	67.1%
Rent Regulated Units	7,500	18,837
Units In 1-4 Family Homes	48.8%	38.0%
Units In 5-19 Unit Buildings	23.2%	13.1%
Units In 20+ Unit Buildings	27.9%	48.7%
Housing Production	District 39	Citywide Average
Housing Units In 2023	75,029	72,971
New Housing Units In 2024	399	740
Housing Units In 2024	75,428	73,711
Percent Change In 2024	0.53%	1.00%

View the tracker at tracker.nyhc.org

thenyhc.org | @thenyhc

NEW YORK___________ HOUSINGCONFERENCE

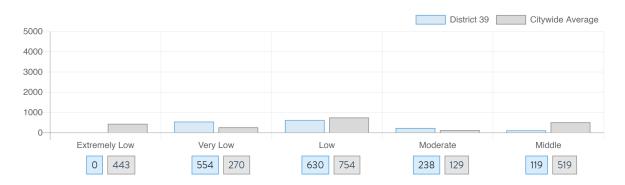
SHAHANA HANIF

NY City Council District 39 🗑 @CMShahanaHanif

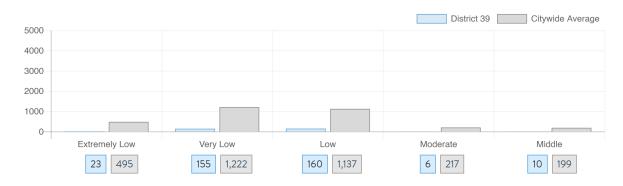
Downtown Brooklyn-DUMBO-Boerum Hill, Carroll Gardens-Cobble Hill-Gowanus-Red Hook, Park Slope, Windsor Terrace-South Slope, Sunset Park (West), Green-Wood Cemetery, Prospect Heights, Borough Park, Kensington, Flatbush (West)-Ditmas Park-Parkville, Prospect Park

What affordable housing is being produced?

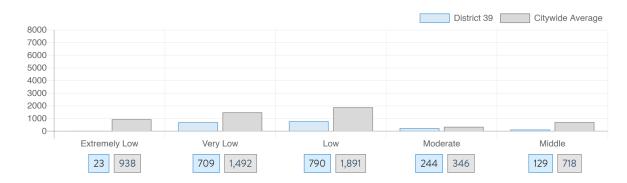
Affordable housing construction in district compared to Citywide average: 2014 - 2024



Affordable housing preserved in district: 2014 - 2024



Total affordable housing production in district: 2014 - 2024



Source: github.com/thenyhc/citycouncildistricthousingtracke

View the tracker at tracker.nyhc.org

thenyhc.org | @thenyhc

NYCI

HOUSING TRACKER